"WHAT'S UP" WITH COBB COUNTY GIS



Jennifer Lana
Cobb County GIS Manager

Jennifer.Lana@cobbcounty.org

COBB COUNTY

- Northwest Georgia (USA), Atlanta Metro
- Population: ~ 789,000
- 340 square miles
- 5000 County Employees







MY BACKGROUND

- First learned GIS in college (undergrad & grad school)... mid 1990's
- Started with ArcINFO & Cartography classes... "Command Line" GIS
- My First Job was as a Geologist... within first few weeks I was put with the GIS Team
- Professionally working in GIS for 25 years













LET'S FOCUS ON "POST-COVID"

THE "NEW OFFICE"

- ~ WORK FROM HOME ~
- ~ MANAGING A REMOTE TEAM ~
 - ~ COVID-19 LEAVE POLICIES ~
- ~ LAPTOPS FOR MOST STAFF ~
- ~ ONLINE MEETINGS ARE THE NORM ~

TEAM WORK MAKES THE DREAM WORK

Online
Brainstorming
Sessions





EVEN WITH ALL THE CHANGES...

GIS HAS SOLUTIONS

- We know the data
- We can provide access to the data
- We can analyze data
- We can make dashboards

MODERN OBJECTIVE (POST COVID):

TEACH ABOUT "DATA LITERACY" (NOT "MAPS") IN THE CONTEXT OF ANSWERING QUESTIONS FOR EXECUTIVES & CITIZENS

CURRENT VERSIONS

- Main PORTAL, RDS & ArcMap Desktop is at 10.8.1
 - Upgrade plans to go to 10.9.1 this fall
 - Then a whole restructure of our REST services and data connections need to be done before we move to 11.
- ArcGIS PRO latest version
- MISSION & INDOORS systems: version 11
- SQL: 2017
- Pictometry & Connect: on-site & Cloud Based
- Citrix FTP/Sharefile: Hosted
- VertiGIS (Geocortex):

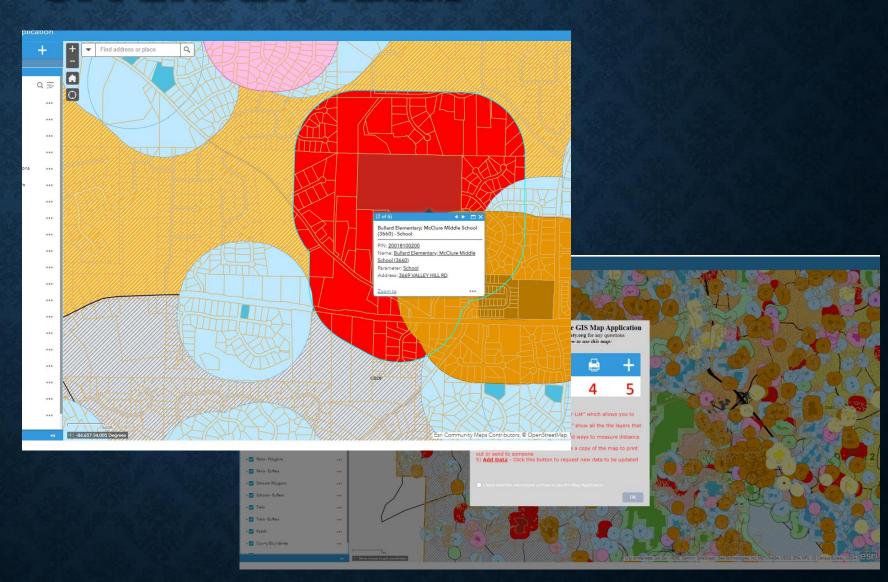
ESRI INDOORS & MOBILE SOLUTIONS FOR COUNTY ASSET PROPERTY MANAGEMENT (IN PROGRESS)

- In year 2 of 3 of project for INDOORS
 - 2 million Sq foot county buildings
- Starting Cityworks summer of 2023
 - Integrate with indoors and Cobb GIS.



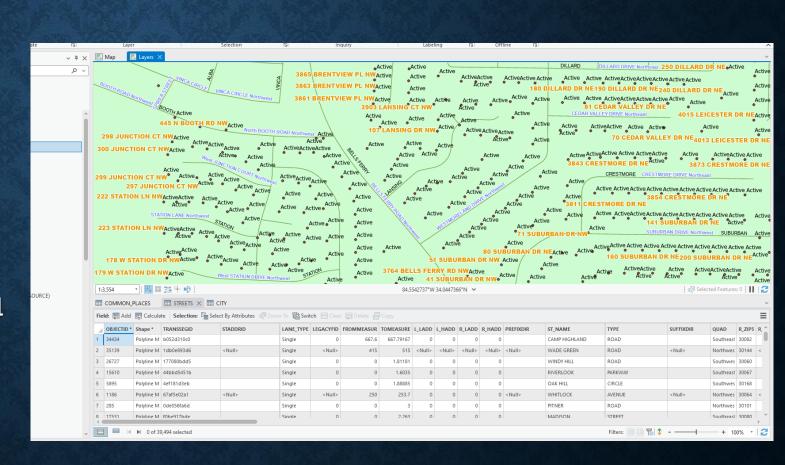
NEW APPLICATION FOR SHERIFF: FOR SEX OFFENDER TEAM

- Automatic buffer creation around sites of interest
- Applicants must prove they are not in certain zones (school, daycare, pool, etc..). Using GIS for this.
- All ESRI based for Admin staff at Sheriff Office



ESRI ADDRESSING MODEL (IN PROGRESS)

- Moving our older CAR (Cobb Address Repository) to ESRI Address Solution.
- CAR was implemented over 13
 years ago at Cobb by Robert
 Appleby and Spatial Focus.
 Worked fantastic!
- With ESRI platform changes and database upgrades, we need a new model.

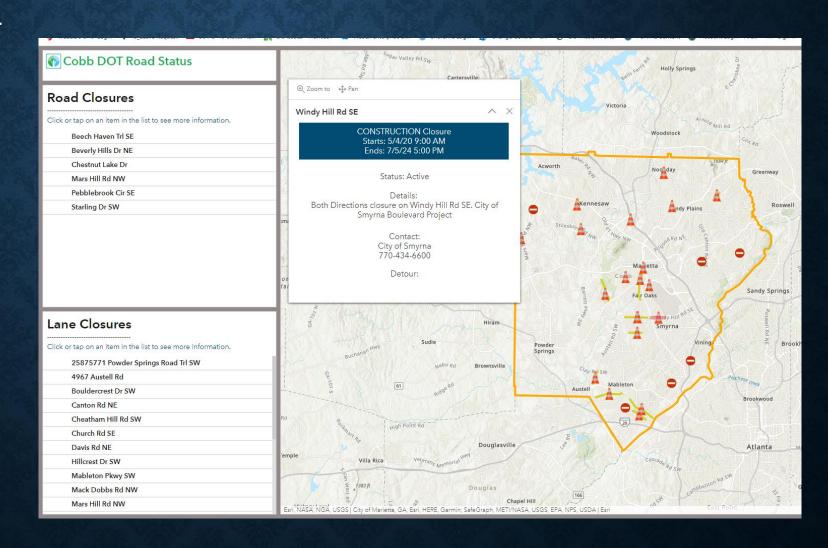


ROAD CLOSURE APP

- Moving away from custom built (by Arcadis) Cobb
 Commuite
- Originally built on Leafet open-source platform
- ESRI Road Closure App

• Public Link:

https://www.cobbcommute.org



NEW DATA CENTER (IN PROGRESS)

- Part of SPLOST Program
- Entire Cobb IT moving.
- New site is 3 miles from current
- Over 800 servers total.
- 59 GIS Servers total (3 are SQL)
 - 9 more to go
 - Way more work than we thought!



3 SUMMER INTERNS (THINK FUTURE **EMPLOYEES!)**

Jack Bosio

- Senior at Kennesaw State University BS in Geospatial Sciences One of his favorite places in the world is Highlands, North Carolina where his family has a cabin! Jack's favorite place in Cobb County is the Sope Creek portion of the Chattahoochee River National Recreation Area!

Jeffrey Chen

- Senior at Kennesaw State University BS in Geospatial Sciences One of his favorite places in the world is the Cohutta Mountains in Northwest Georgia, this was one of the first places he went solo camping!
- Jeffrey's favorite place in Cobb County is Mostly Mutts where he volunteers!

Brody Baer

- Senior at Kennesaw State University BS in Geospatial Sciences One of his favorite places in the world is County Kerry in Ireland, where he visited in high school!

ESRI UC 2023

- Cobb County Manager: Dr Jackie
 McMorris is attending!
- Maps in Map Gallery
- Panel leader for the YPN (Young Professional Network) on Thursday July 13th)

WELCOME TO THE 2023 ESRI USER CONFERENCE

Get a front-row seat to explore the future of GIS capabilities and discover the innovative ways GIS is being used to create a more sustainable and resilient world.



DETAILED AGENDA

← Go to Detailed Agenda

YPN: Strategies to Develop GIS Leaders

YOU ARE A PARTICIPANT

Thursday, Jul 13 | 1:00 PM - 2:00 PM PDT (4:00 PM - 5:00 PM EDT)

Join us to hear tactics and strategies from professionals that come from various backgrounds on how to become a leader in the GIS field.

SPEAKERS



Adam Carnow



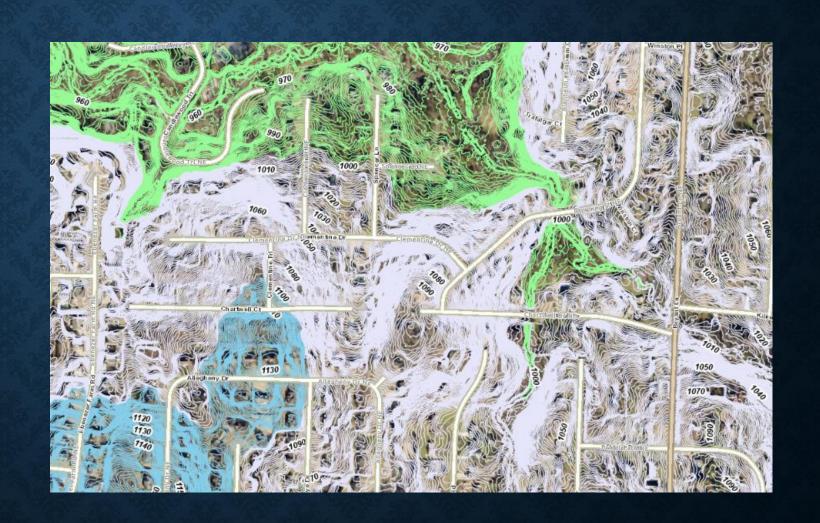
Jennifer Lana
Cobb County - GIS



PDSKC/LINK-GIS

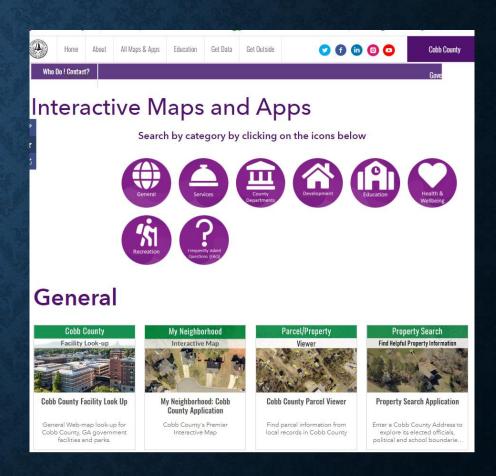
IMAGERY (PICTOMETRY/EAGLEVIEW)

- Have new LIDAR and 1 ft contours from 2022
- Yearly imagery acquisition for orthos & obliques
- Working on new amendment to this contract to extend for another 5 years
- 2023: Updated
 Planimetric/Impervious data
 set from imagery
 - We call this "URBAN FEATURES"



OTHER VENTURES...

- Attended ESRI SERUG
- UMAX Water Department Billing software (GIS-centric)
- ESRI Monitor in new data center
- Still support ATL Braves (games and drone detections)
- It Summer... so that is state Tax Digest time (parcels, data, etc...)
- NO CURRENT ELECTIONS ©



NEXT STEPS FOR US:

- Helping local leaders, at different agencies, use GIS from a centralized workflow (School Board, Health Dept, Cities)
- Develop Centralized Data Analytic Team
- Software Upgrades
- New GIS positions posting now & this summer!
- Researching ESRI URBAN
- Expanding SQL knowledge and skills

THANK YOU!





- Jennifer Lana
- Cobb County GIS Manager
- Jennifer.Lana@cobbcounty.org